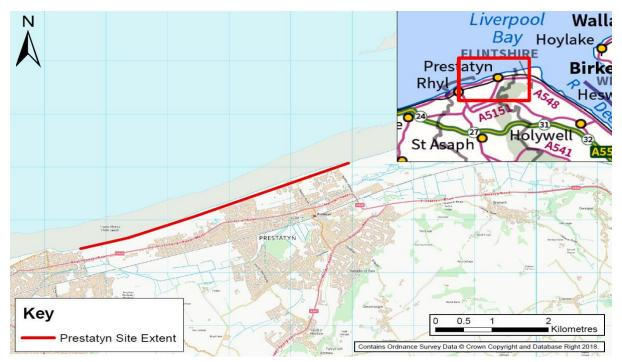
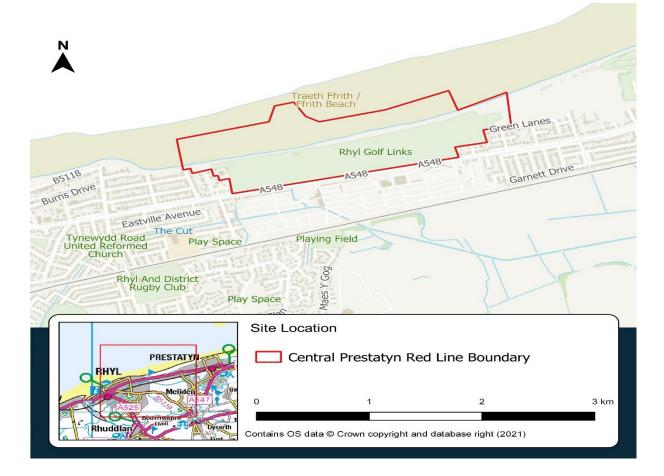
Appendix 1: Prestatyn Coastal Defence Scheme - Location and Design

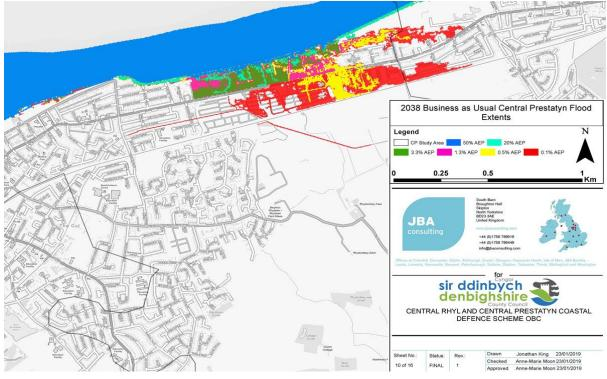
Prestatyn frontage



Although the entire frontage (shown by the red line in the location plan above) will eventually need improvements, the Central Prestatyn Coastal Defence Scheme focuses on the area of most immediate concern, adjacent to Rhyl Golf Club: see below



Prestatyn flood risk map adjacent to Rhyl Golf Club



Prestatyn coastal flood alleviation design (earth embankment location indicitave)

